
### OFF-SITE CONTEXT PHOTOGRAPHS



1 DIAMOND TEAGUE PARK & ANACOSTIA RIVERWALK TRAIL




2 EARTH CONSERVATION CORPS



 ${f 3}$  main pump station - south elevation



4 OST PUMP STATION - SOUTH ELEVATION



**5** NATIONAL'S BALLPARK ENTRANCE



6 THE YARDS PARK

## DC WATER OCCUPIED SITES

### EXISTING CONDITIONS

#### **LEGEND**

SITE BOUNDARY

100 YEAR FLOODPLAIN

STRUCTURES TO BE RAZED

STRUCTURE TO BE PARTIALLY RETAINED

STRUCTURE TO BE RELOCATED

WATER

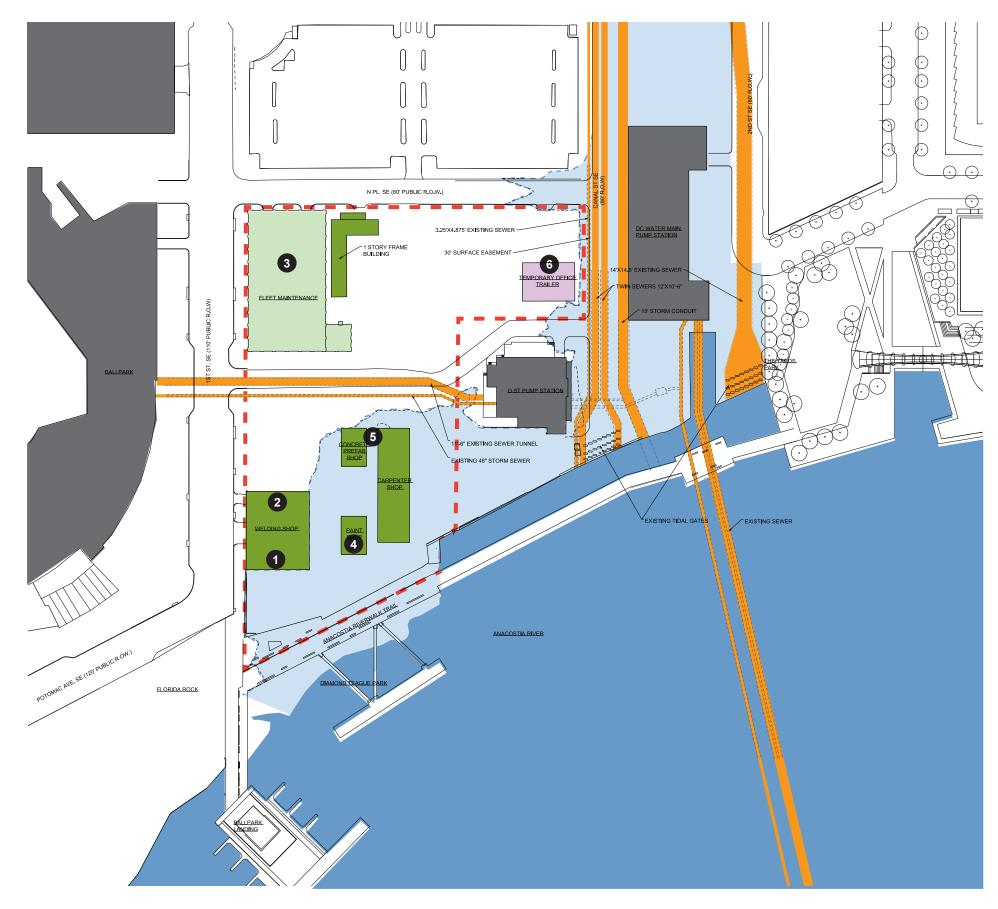
BELOW GRADE INFRASTRUCTURE

#### STREET CLOSING NOTES

- 1) O STREET SE CLOSED FROM FIRST STREET TO CANAL STREET AS OF ACT NO. 307 & ACT NO. 592, EFFECTIVE OCTOBER 3, 1960. LAND TRANSFERRED TO D.O.C.
- 2) CANAL STREET SE CLOSED SOUTH OF N PLACE TO WATER AS OF ACT NO. 307 & ACT NO. 592, EFFECTIVE JUNE 21, 1965. LAND TRANSFERRED TO D.O.C.
- WELDING SHOP
  BUILT BETWEEN 1928-1937
- FLEET MAINTENANCE BUILDING
  BUILT 1939
- PAINT SHOP
  BUILT POST-1999
- CONCRETE PREFABRICATION SHOP (RAZE PERMIT ISSUED)
  BUILT C. 1928

CARPENTER SHOP BUILT BETWEEN 1928-1937

6 TEMPORARY OFFICE TRAILERS



**FORESTCITY** 

DC WATER OCCUPIED SITES



1 WELDING SHOP - SOUTH ELEVATION





 ${f 5}$  concrete prefab & carpenter shop - north elevation



3 FLEET MAINTENANCE SHOP - SOUTH ELEVATION



4 PAINT SHOP - SOUTH ELEVATION



6 TEMPORARY OFFICE TRAILERS - WEST ELEVATION

# DC WATER OCCUPIED SITES

**FORESTCITY** 

S-07